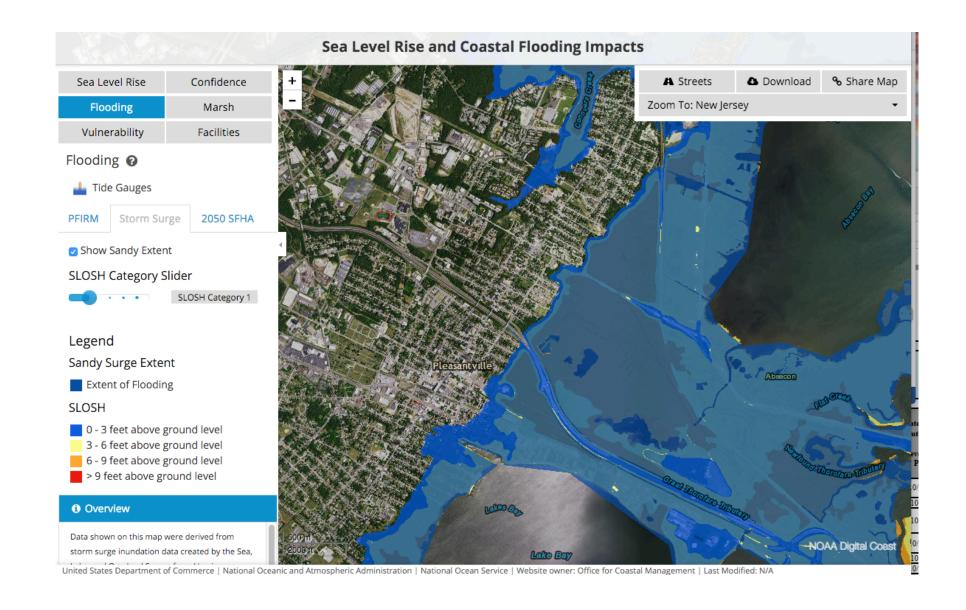
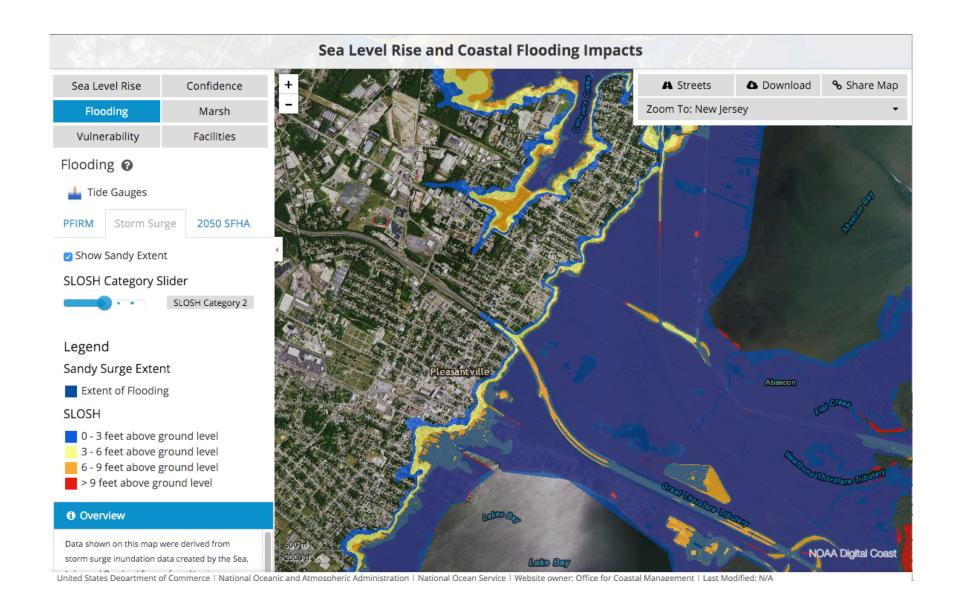
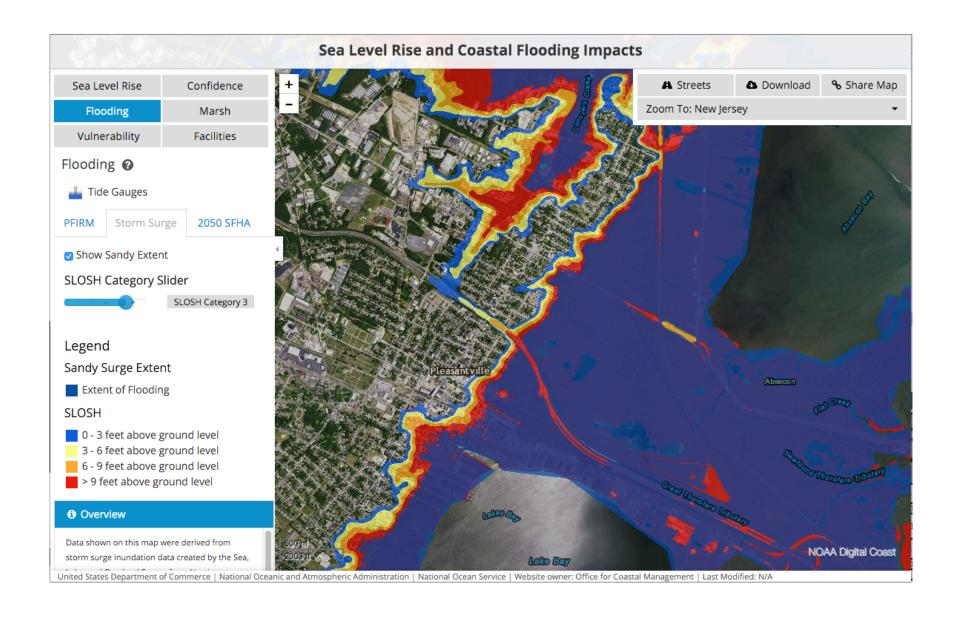
FLOOD INUNDNATION MAPS

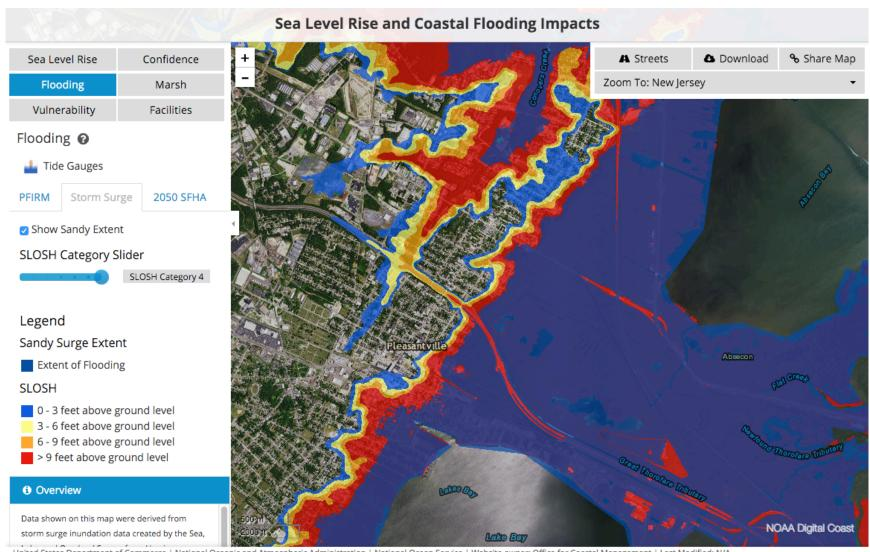
http://njfloodmapper.org/slr/

- 1. WHOLE CITY (CATEGORY 1 THROUGH 4)
- 2. SOUTHERN PLEASANTVILLE (CATEGORY 1 THROUGH 4)
- 3. NORTHERN PLEASANTVILLE (CATEGORY 1 THROUGH 4)

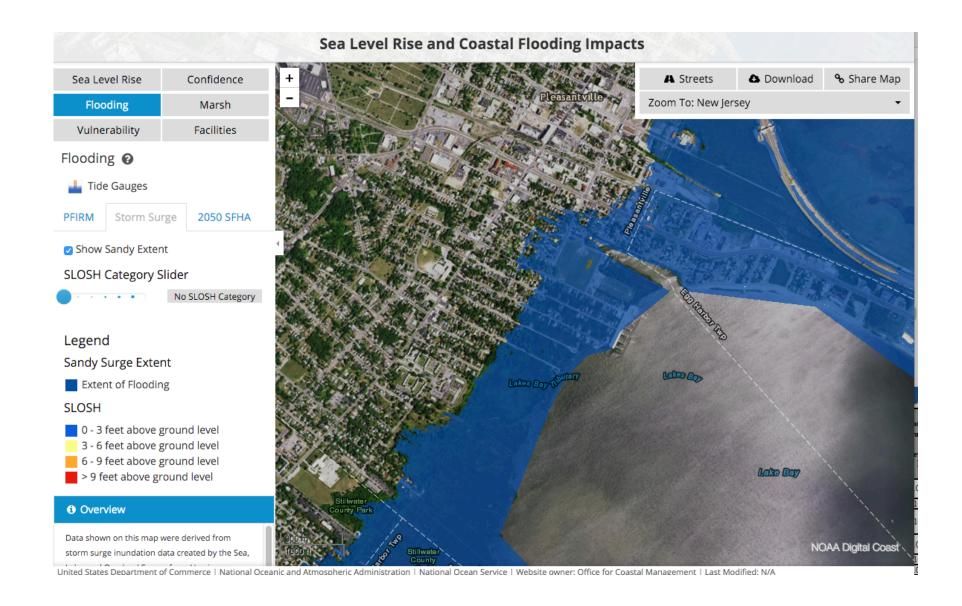




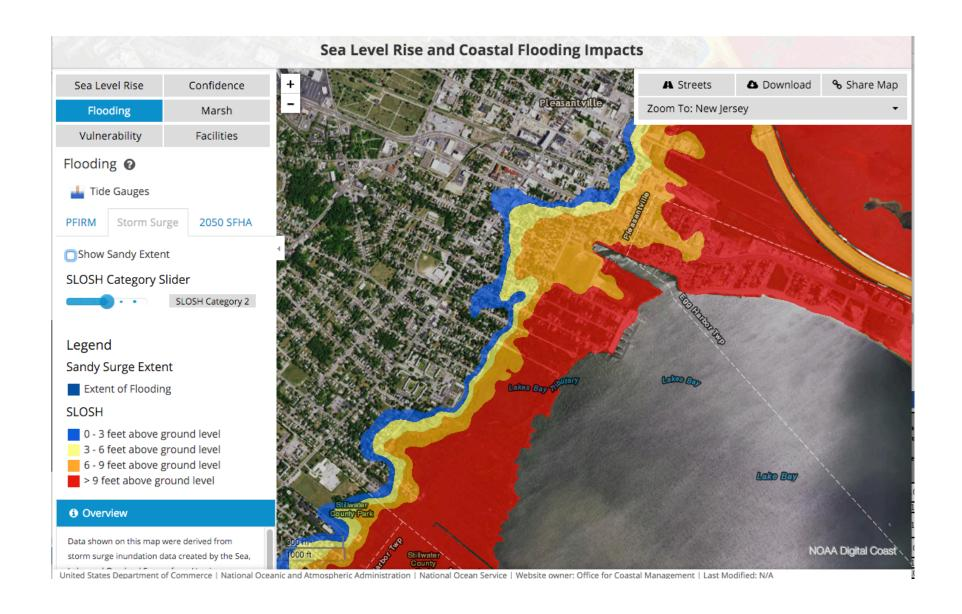


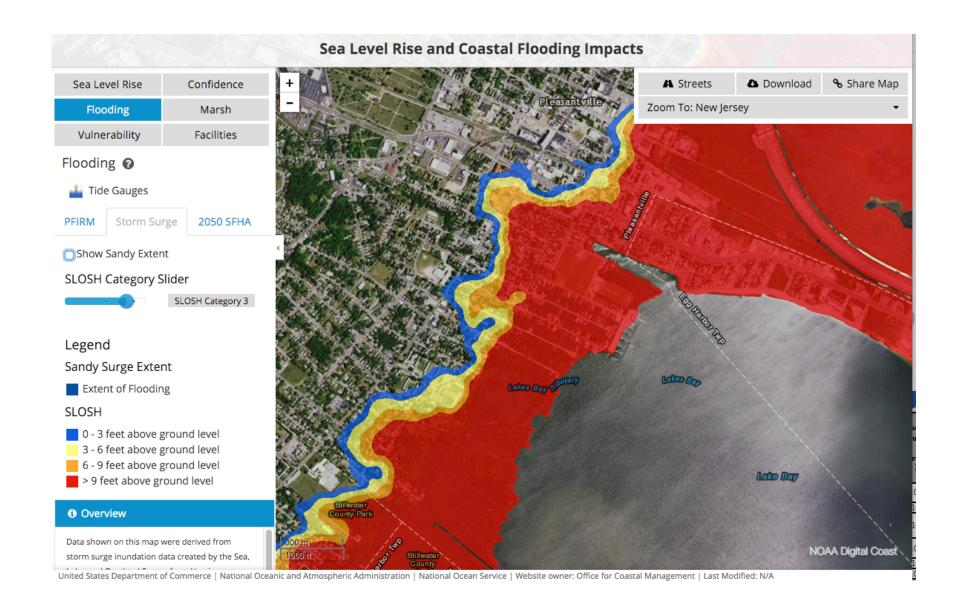


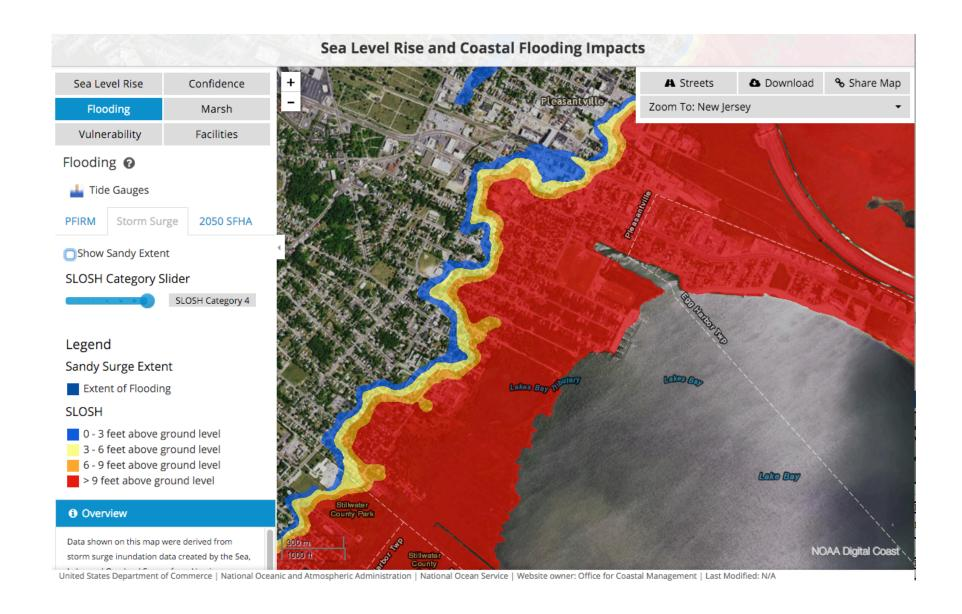
United States Department of Commerce | National Oceanic and Atmospheric Administration | National Ocean Service | Website owner: Office for Coastal Management | Last Modified: N/A

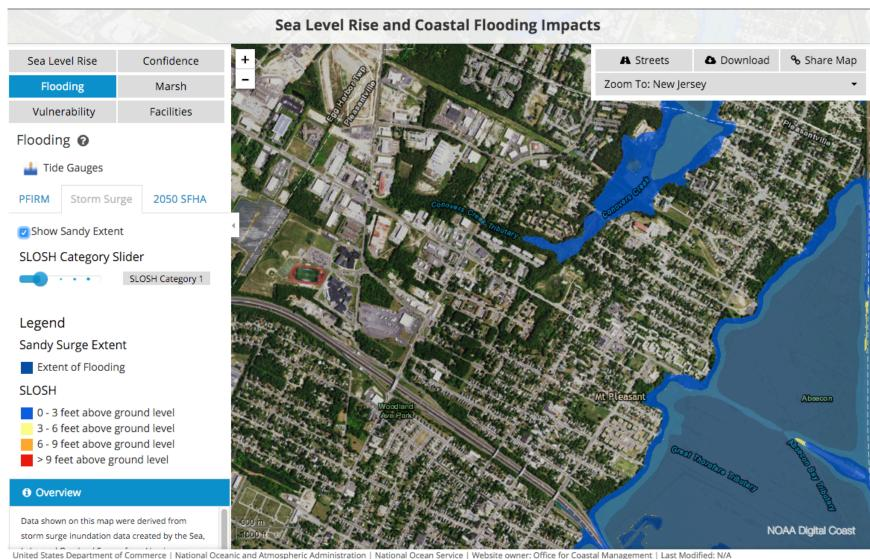


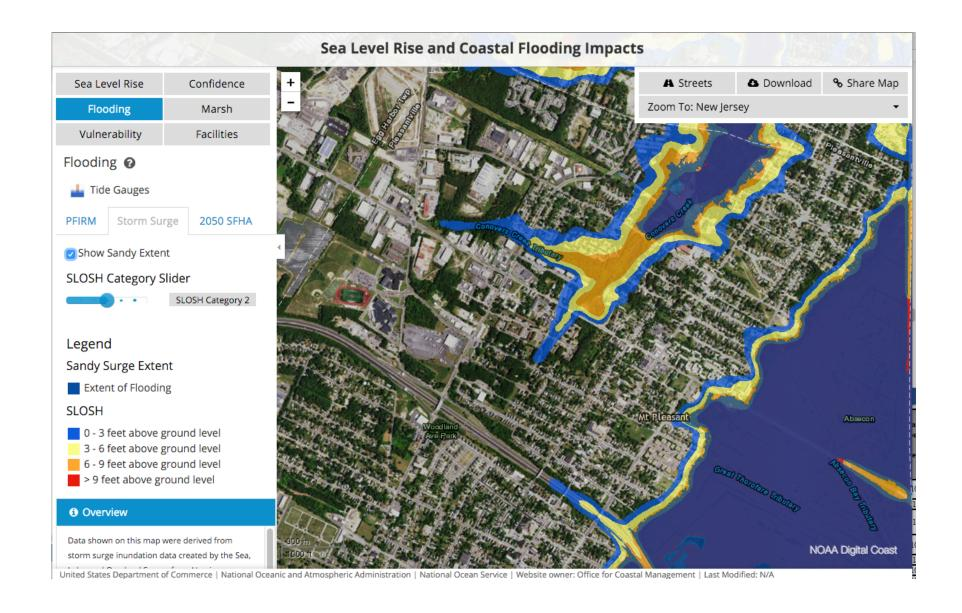


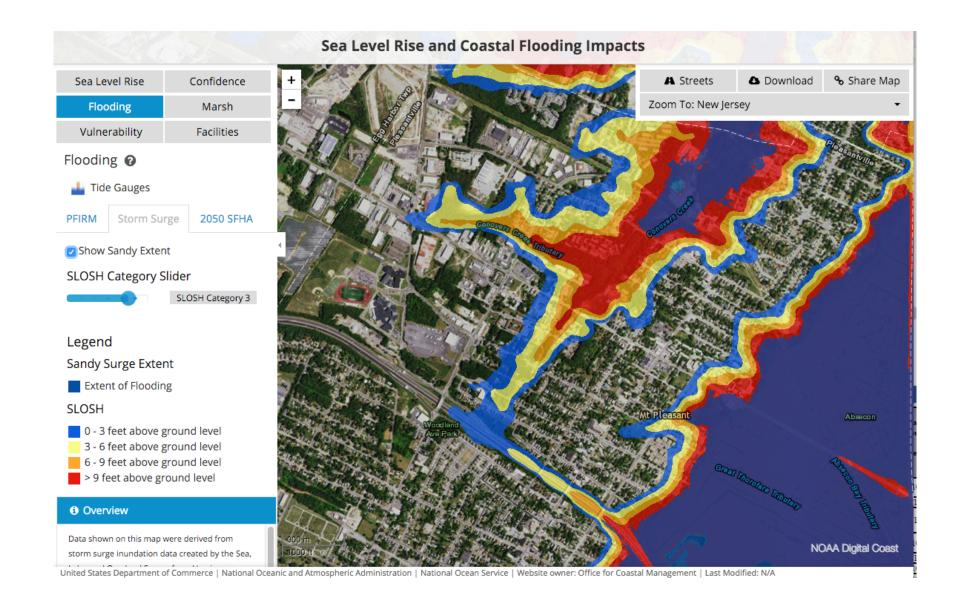


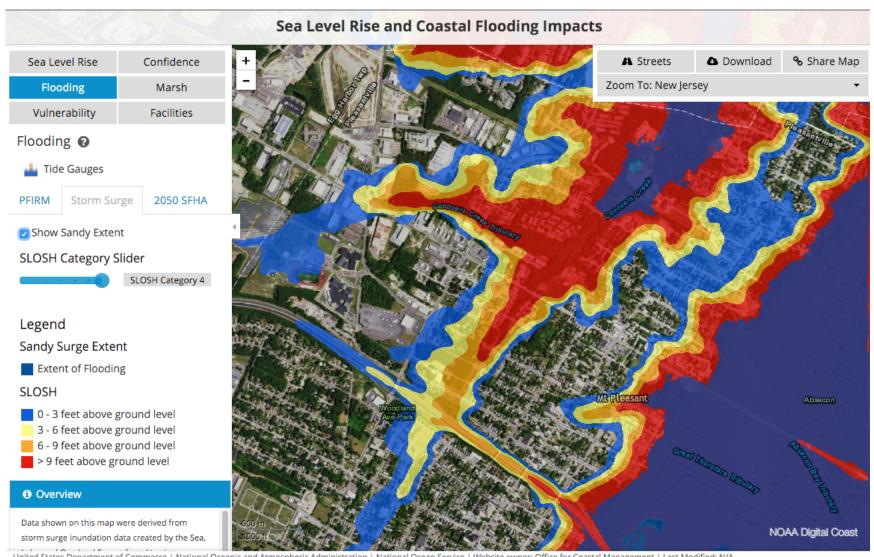












United States Department of Commerce | National Oceanic and Atmospheric Administration | National Ocean Service | Website owner: Office for Coastal Management | Last Modified: N/A